



Proposed Map Amendments

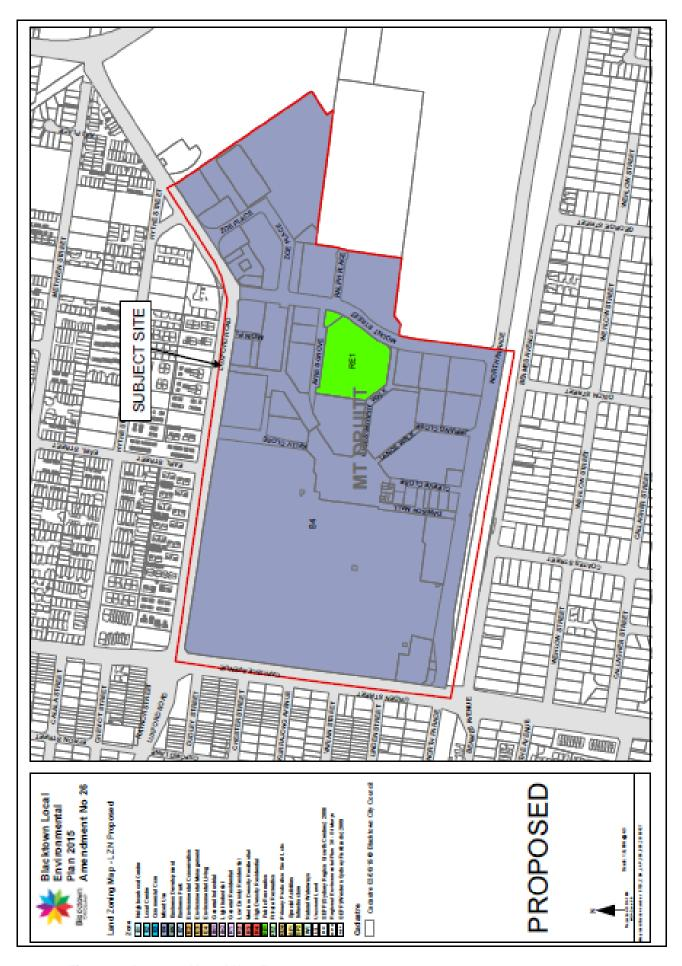


Figure 1 - Proposed Land Use Zone map

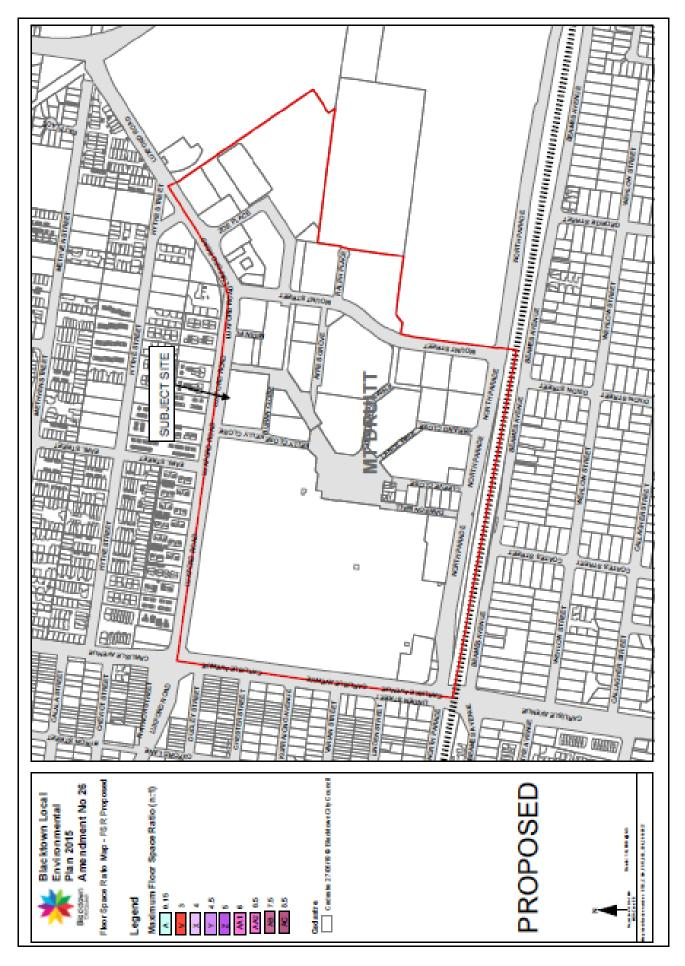


Figure 2 - Proposed Floor Space Ratio map

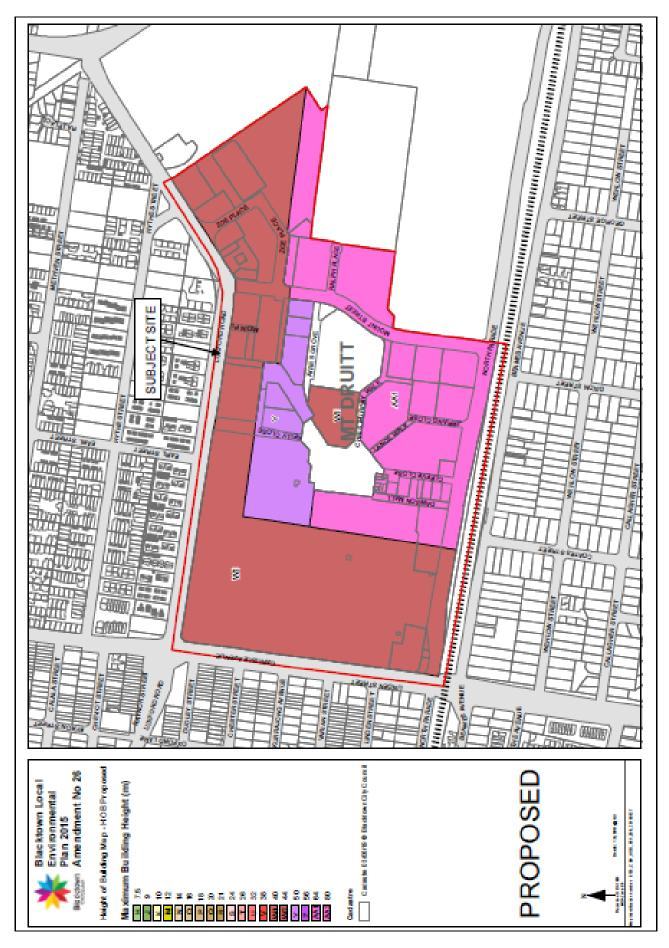


Figure 3 - Proposed Height of Building map

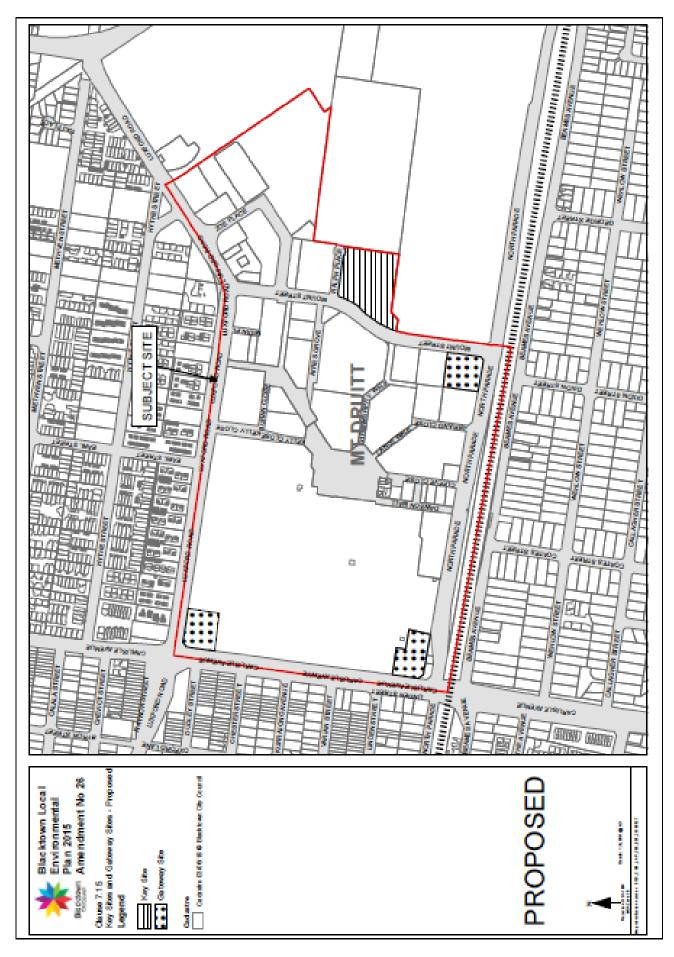


Figure 4 - Proposed Key Sites and Gateway Sites map

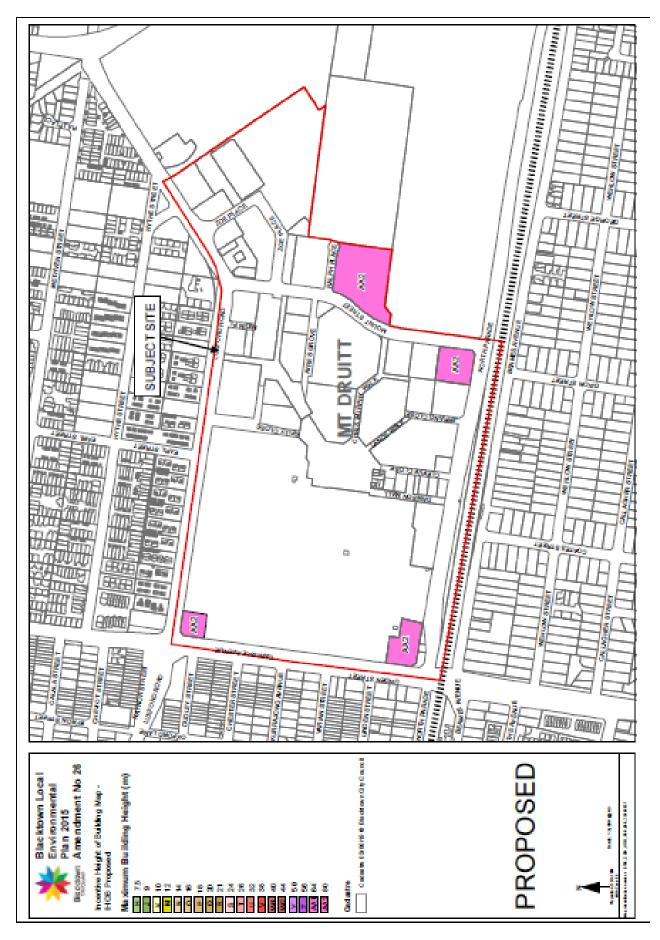


Figure 5 - Proposed Incentive Height of Building map